
# CITY WIDE MASTER PLAN







#### 13 NEIGHBORHOODS ONE CITY

## TEAM

#### PLANNERS URBAN DESIGNERS LANDSCAPE ARCHITECTS

ECOLOGISTS ENGAGEMENT EXPERTS PROGRAMMERS CIVIL ENGINEERS PUBLIC HEALTH TRANSPORTATION ENGINEERS SUSTAINABILITY PLANNERS ECONOMISTS DATA ANALYSTS GRAPHIC DESIGNERS



## TEAM

#### **SASAKI TEAM**





Brie Hensold PRINCIPAL-IN-CHARGE URBAN PLANNER

**Gina Ford, ASLA** DESIGN PRINCIPAL LANDSCAPE ARCHITECT



Caitlyn Clauson PROJECT MANAGER URBAN PLANNER



Romil Sheth URBAN DESIGNER



Nina Chase LANDSCAPE ARCHITECT



Allen Penniman PLANNER / MGMT SUPPORT

#### **CONSULTANT PARTNERS**



Nick Jackson COMPLETE STREETS TOOLE DESIGN



Eleanor Pries Grace Wu URBAN PROTOTYPES SITELAB



Christi Apicella Gary McNaughton TRANSIT/CARS MCMAHON



Shuprotim Bhaumik Kyle Vangel ECONOMICS & POLICY HR+A



Byron Stigge, P.E. INFRASTRUCTURE + ENERGY LEVEL



Julia Africa PUBLIC HEALTH HARVARD CENTER FOR HEALTH AND THE GLOBAL ENVIRONMENT

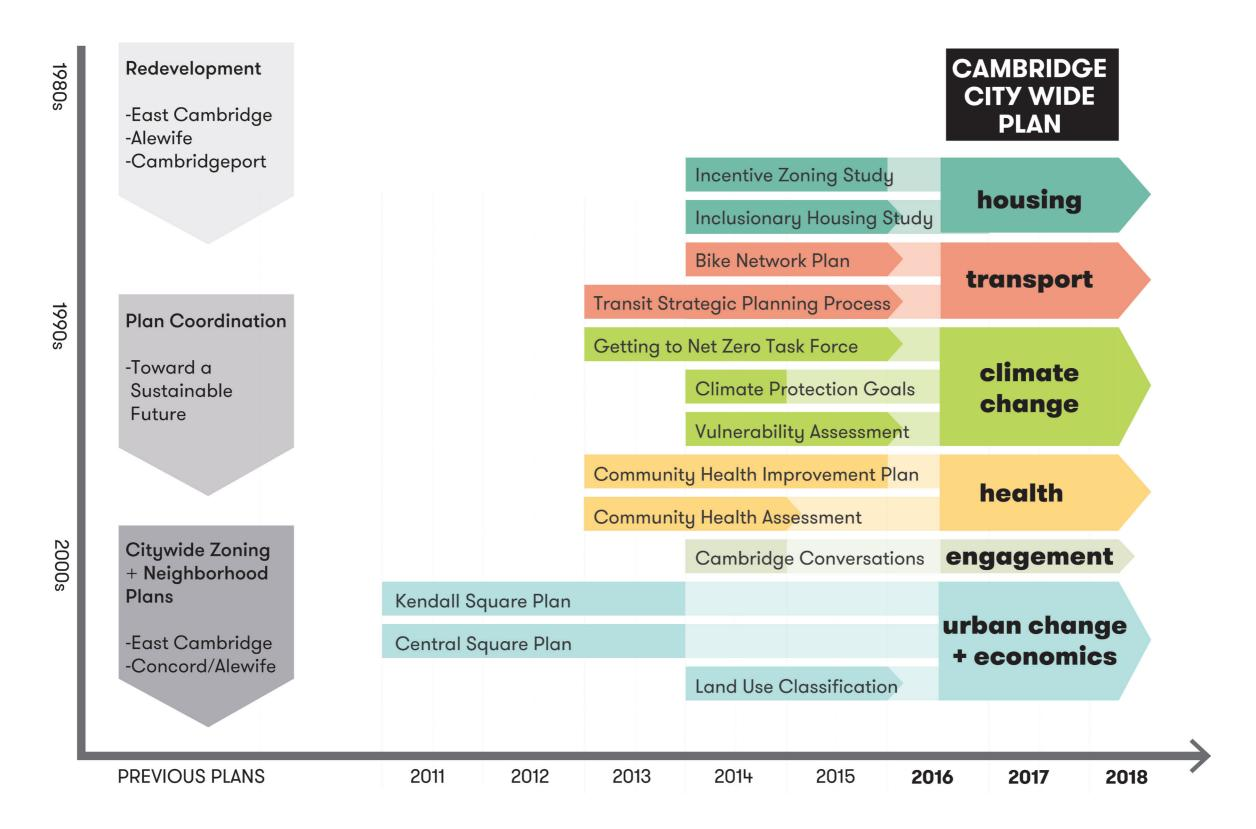
# CAMBRIDGE APPROACH

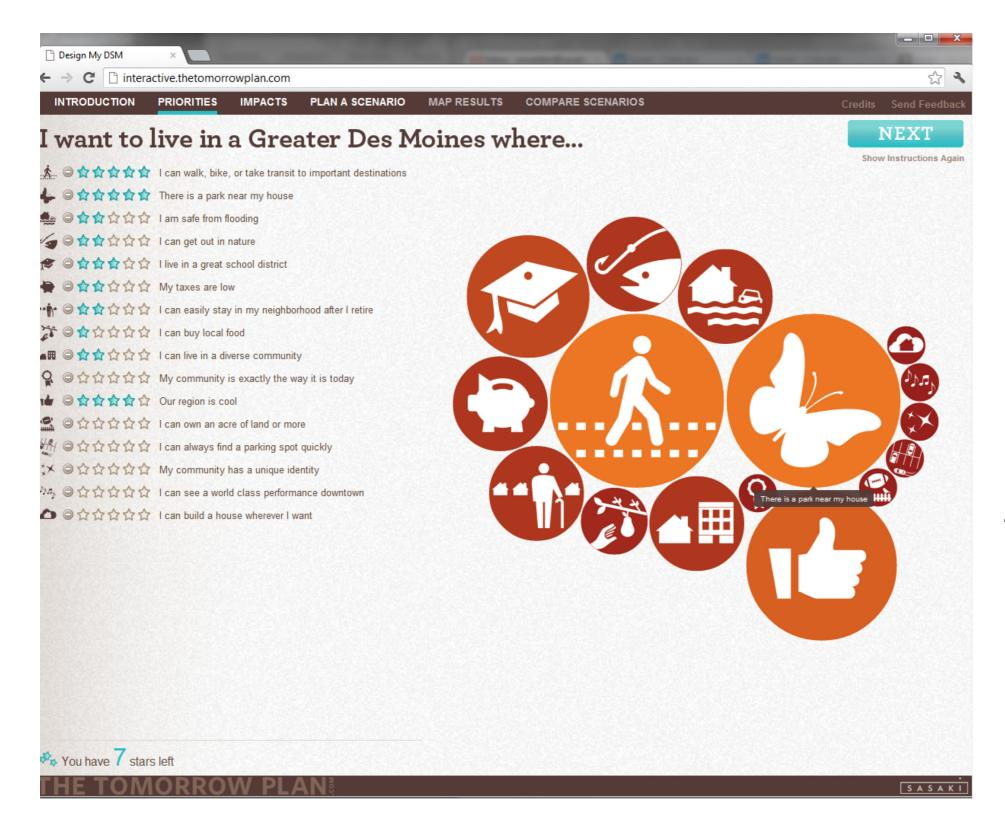
1. SHARED VISION 2. ENGAGEMENT & OUTREACH 3. EXPERIMENTATION 4. ACTION-ORIENTED 5. "SYSTEMS-THINKING"

# "ALL FOR ONE, ONE FOR ALL"

SHARED VISION THROUGH COLLABORATION

#### WE KNOW THERE'S A LOT TO BUILD ON





THE TOMORROW PLAN DES MOINES, IA

## WE BELIEVE THAT THERE ARE COMMON VALUES



**#1 VALUE** -ACCESS TO CLEAN AIR, WATER, & LAND"

PARK CITY MASTER PLAN BRIDGEPORT, CT

#### WE BELIEVE THAT THERE ARE COMMON VALUES



#### BUT IT'S OKAY TO DISAGREE

#### THINKING ACROSS BOUNDARIES CAN REVEAL COMMON THREADS

THE TOMORROW PLAN DES MOINES, IA

# AND OUTREACH

# "IN YOUR OWN WORDS"

#### WE BELIEVE THIS PROCESS CAN BE TRANSFORMATIVE

REBUILD

DESIGN

# Rebuild One City Unifying a Resilient Asbury Park, March 22, 2014

**REBUILD BY DESIGN** ASBURY PARK, NJ

## WITH NEW PLATFORMS FOR CONVERSATIONS...

#### **TECHTOWN INNOVATION DISTRICT PLAN** DETROIT, MI





. . .



OPEN FORUMS

```
PROGRAM CHIPS
```



REPORTING



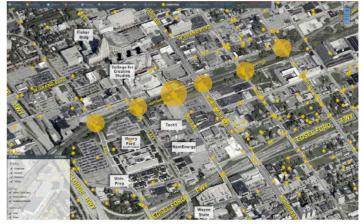
#### MyDistrict Survey



WHERE IS THE BOUNDARY FOR TECHTOWN?




WHERE DO YOU COLLABORATE?



WHAT AREAS DO YOU CONSIDER UNSAFE?

#### ... SHARING AND LISTENING

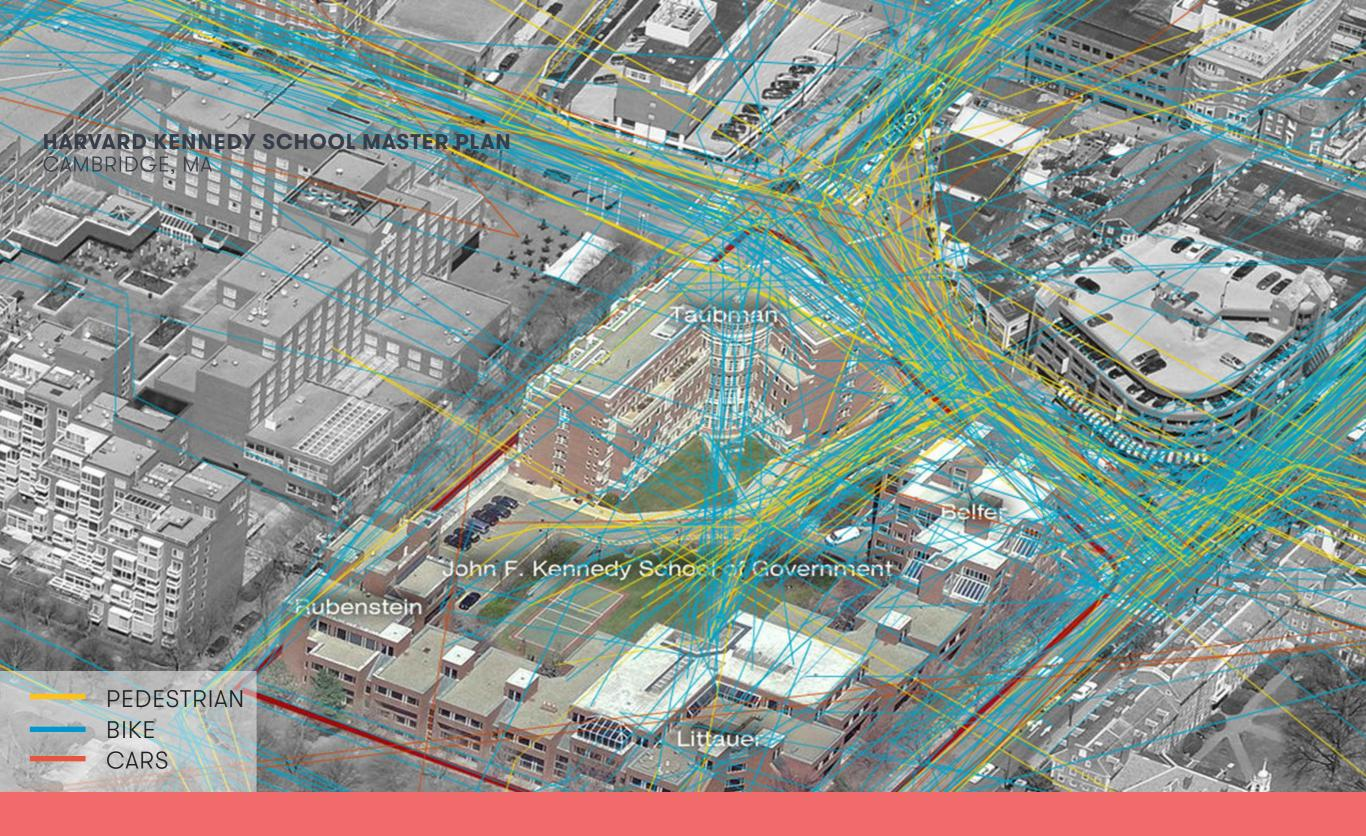




#### WE GET INSPIRED BY YOUR STORIES.

## INQUIRY AND EXPERIMENTATION


# "ASSUME NOTHING; TEST EVERYTHING"



#### WE BELIEVE IT'S IMPORTANT TO **DEFINE THE PROBLEM** BEFORE SEARCHING FOR ANSWERS

#### DATA MUST BE RIGOROUS AND ACCESSIBLE

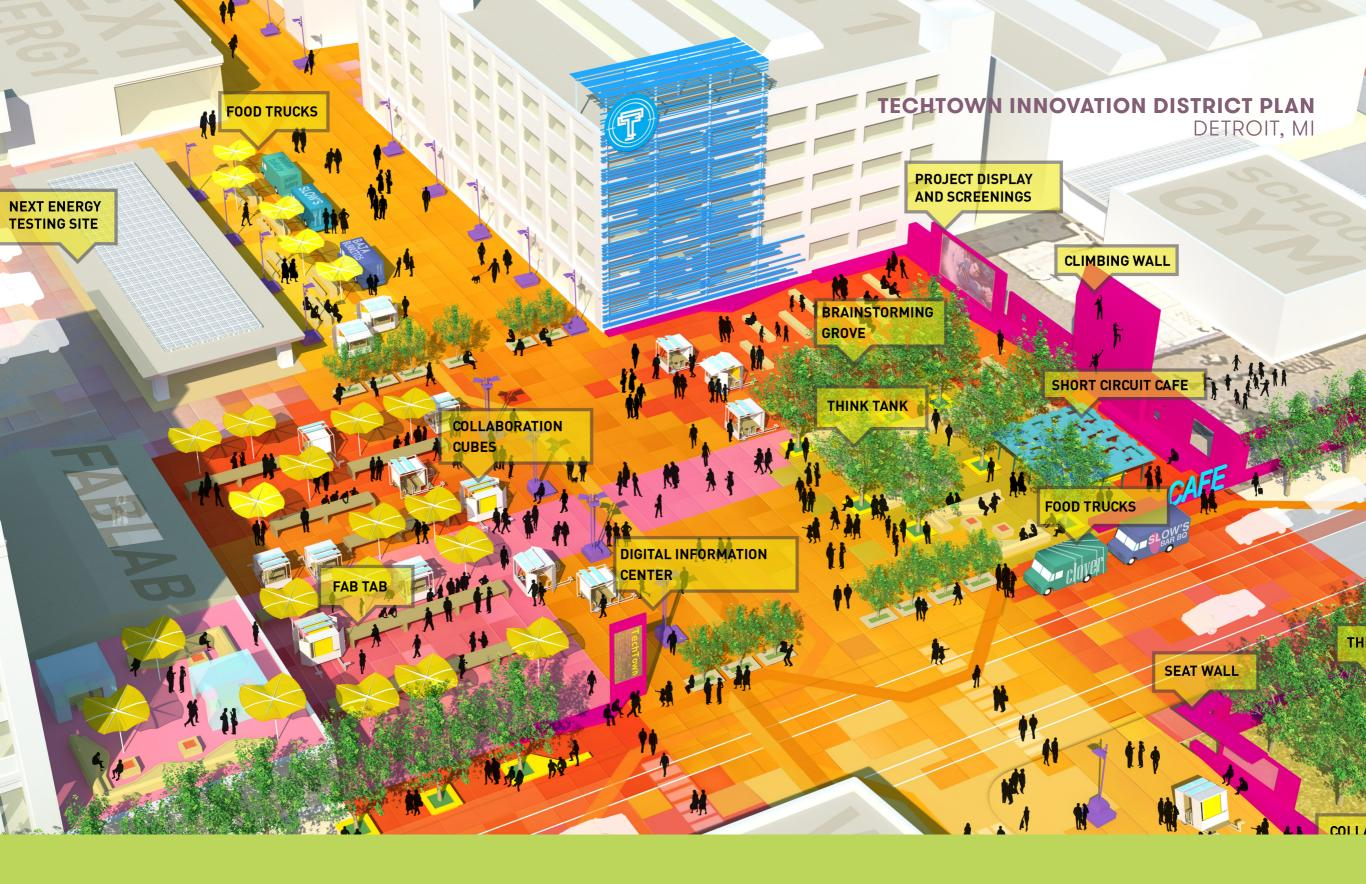
nt Tools Applications Plugins Help Models	6								- a ×
◑ ▫ ◦ • ▫ • थ 🛛 🖾 🗖 🚺 🚺 🚺	5020000000	22220	) 📜 🖷 🕀 •						
		Owelling Units:			Gross area: July 2012 🗆 🗉 🐹			▼ Paint Palette X	
	Options		Options Include Filter Concept 1			Options Include Filter			ROAD TYPE SURFACE PROGRAM DEPARTMENTS
						Concept 1			Select a Program Use
	+ Resid	ential 💌	Studio	224	18.9%	Professional Of	ffice 77,318	2.9%	Retail
	104		1 Bed	467	39.4%	Office	435,51	16.5%	Studio
	1 Bed	30 📾 🛏		177	14.9%	Retail	99,488	3.8%	1 Bed
	3 Bed		2 Bed			-			2 Bed
	=,	5 mm	3 Bed	39	3.3%	Mixed Unit	1,164,6		3 Bed
	2 Bed	15 @	Penthouse	21	1.8%	Hotel	152,43	5 5.8%	Penthouse
	Studio		Affordable Units	39	3.3%	Community	33,417	1.3%	Affordable Units
		în 📾	Hotel	218	18.4%	Structured Park	king 111,18	4.2%	Nixed Unit
	Penthouse			1,185		Structured Park	king Underground 557,76	3 21.2%	Hotel
		5 m					2,631,7	71	Community
	Affordable Units	5 m							Surface Parking *
	( • )					-			- Densities Edit Program
	-					-	July 2012		No Selection 0.0 🛨
						Options	Filter		✓ Property Grid X
						Concept 1		•	
	1000								
	00	5				Supply: 2.058 s	spaces; Demand: 1,272; (78	6 sumlus)	
							, , , , , , , , , , , , , , , , , , ,		SMARTPLAN SOFTWAR
			Par	rking Assumption	ns				
				Color Nar		Supply / Demar	nd Type spaces per 1	Value 🔺	
			<b>~ _</b>   -	Ret.			spaces per 1 ▼     spaces per 1 ▼		LINKS PROGRAMMATIC
					idential		spaces per u		AND SPATIAL INFORMA
	- 1 m			Stu			spaces per u		
				🗖 1 Be	ed		spaces per u		TO QUANTITATIVE DATA
				🗖 2 B			▼ spaces per u ▼		
				🗆 3 Be			spaces per u		
2 Song La M	10 Contraction		//-	D Pen			spaces per u •		
		1.50	60-		rdable Units	Demand	▼ spaces per u ▼	0.62	
P II IFI		S A		Mixe		Demand	▼ ▼ spaces per u ▼	0.2	
h 1111		0	X	Con		Demand Demand			
ILVII IV		/ /			face Parking		✓ si per space		✓ Alternatives + Phasing ×
1 77 7	Why Car	/ /			ictured Parking		▼ sf per space ▼		3
	5				ctured Parking U		▼ sf per space ▼		Apply to All Open Docs 🔽 Cumulative
			1 I I I I I I I I I I I I I I I I I I I	and the second se	and the second se		and the second se	100 March 100 Ma	
1	/ (		<u> </u>						X + click to add an alternative



#### DATA, ENGAGEMENT, AND DESIGN GO HAND IN HAND

# "READY, SET, GO"

## ACTION-ORIENTED



#### OUR PLANS ARE VISIONARY, YET GROUNDED

#### WE TEST OUR IDEAS

#### ALLEGHENY RIVERFRONT MASTER PLAN PITTSBURGH, PA

1220

#### SMALL IS **POWERFUL**



## OUR SOLUTIONS ARE NOT ALWAYS PHYSICAL

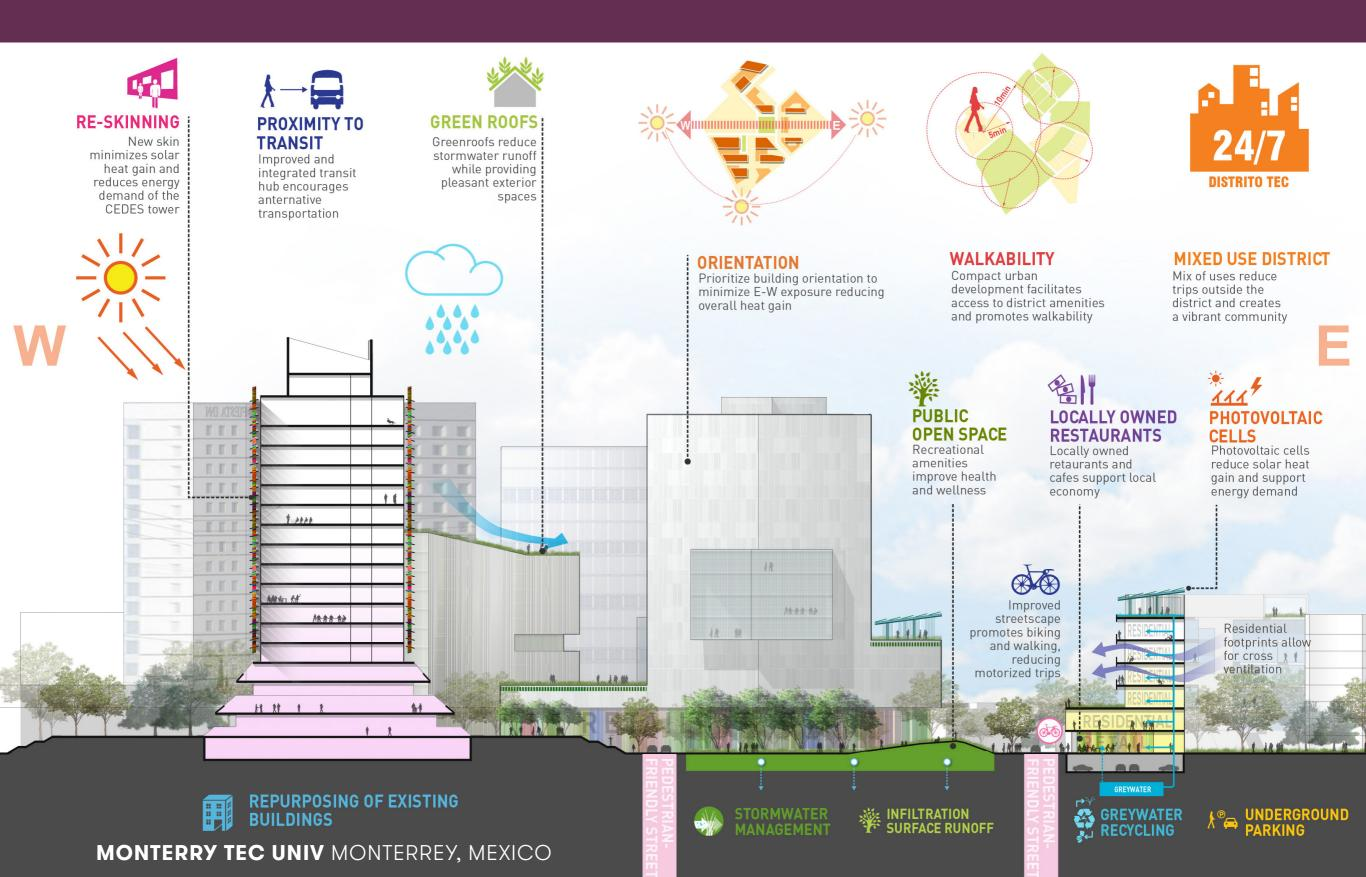


**100 RESILIENT CITIES** BOSTON AND GLOBAL

# "SYSTEMS-THINKING"

LIVABILITY, COMMUNITY HEALTH, AND SUSTAINABILITY

#### WE KNOW CITIES ARE INTERCONNECTED SYSTEMS



#### LANDSCAPE AND ECOLOGY

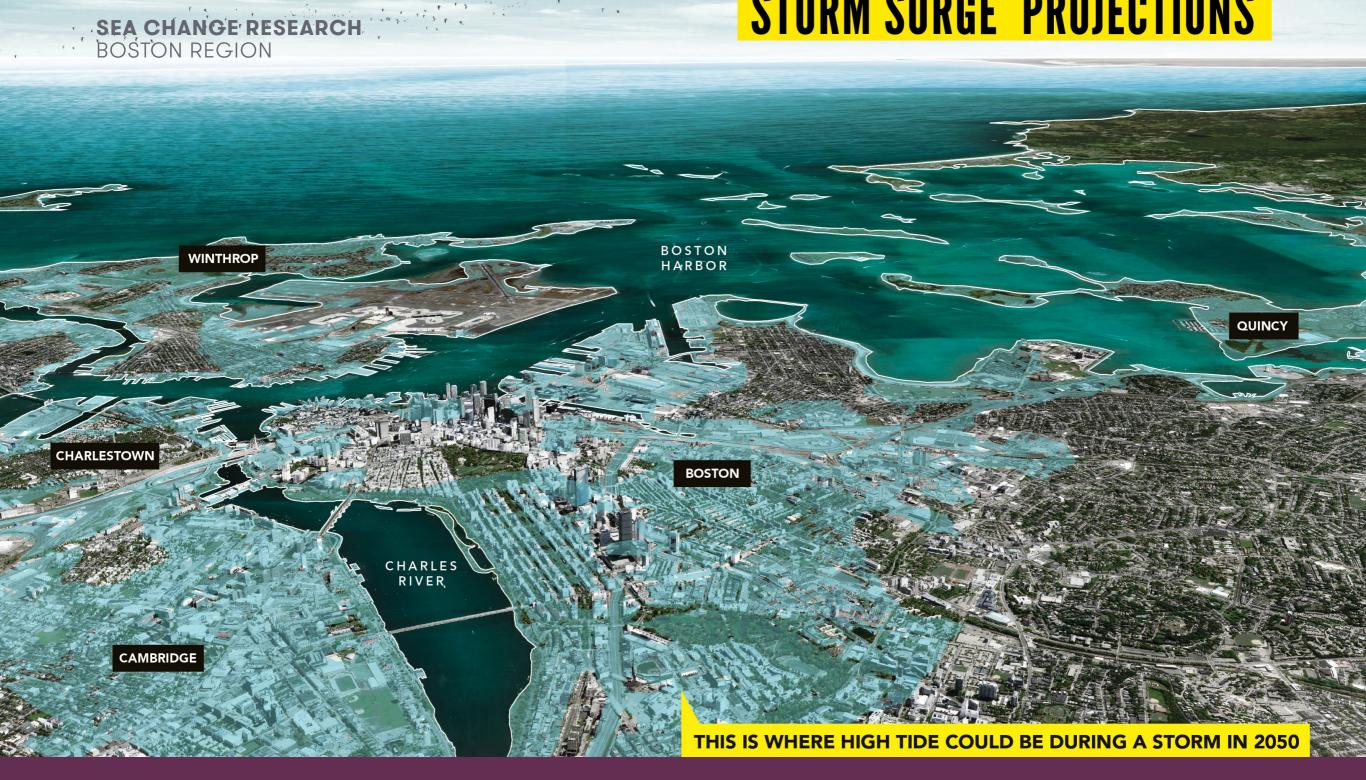


**KENDALL SQUARE** CAMBRIDGE, MA

## INTEGRATED PUBLIC REALM

SAKAPS

## SEA LEVEL RISE + Storm surge projections



#### **ENVIRONMENTAL RESILIENCE**

#### SOCIAL RESILIENCE

**HAVE BEEN DOING THIS MY WHOLE LIFE. THE INDUSTRY HAS NEVER BEEN MORE VULNERABLE."** 

#### "WE WERE HERE DURING THE BLIZZARD OF 1978. IT WAS A MESS."

**"PEOPLE NEED** 

FOR NATURE

THE

RESPECT

EARTH."

SEA CHANGE RESEARCH BOSTON REGION

#### **MOBILITY SYSTEMS**

GOVERNOR'S ISLAND SHARED STREETS MASTER PLAN

NEW YORK, NY

BRIDGEPORT PARK CITY MASTER PLAN BRIDGEPORT, CT

Anita

*"More outdoors things to do as a family with kids, rather than staying home in front of the TV."* 

#### COMMUNITY HEALTH SOCIAL

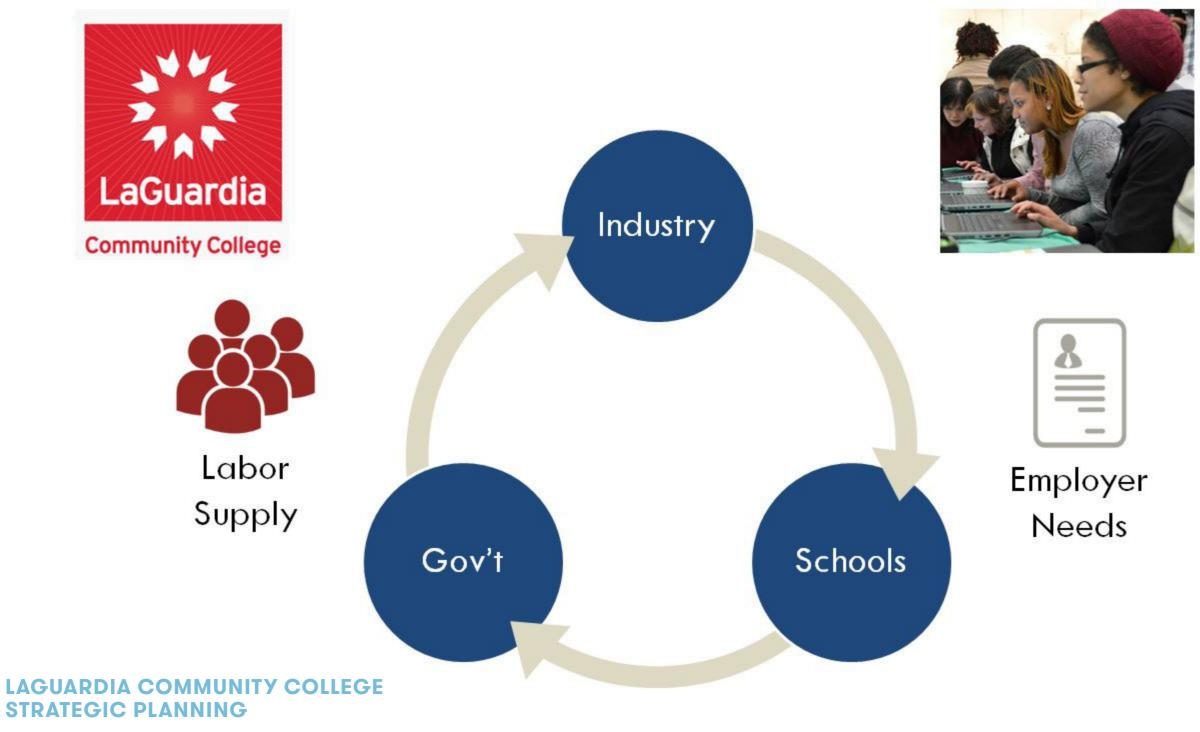
**BRIDGEPORT PARK CITY MASTER PLAN** BRIDGEPORT, CT

Don

*"...it's better in the parks. It's usually cooler."* 

#### **COMMUNITY HEALTH** ENVIRONMENT

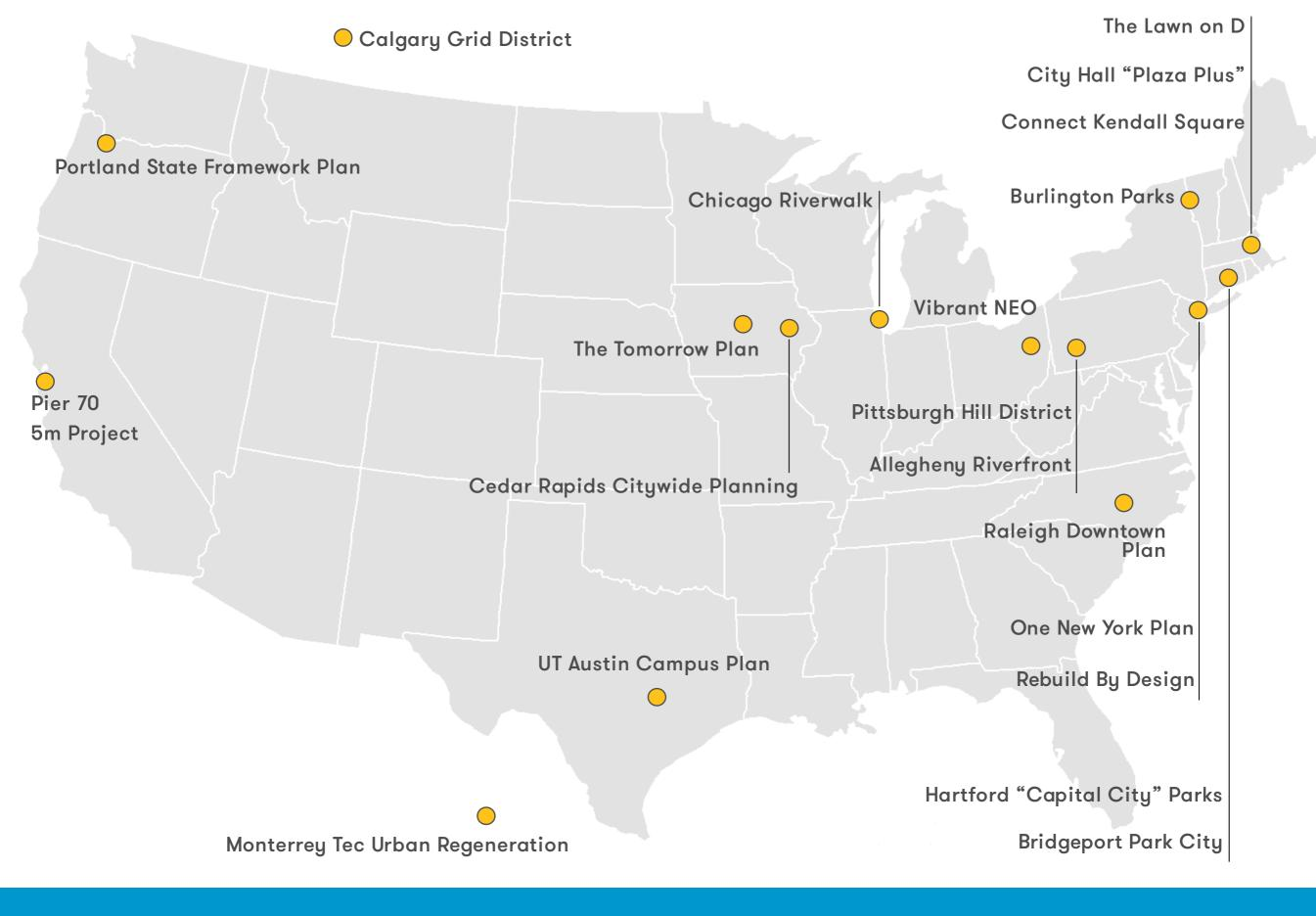
#### **ECONOMIC OPPORTUNITY**



NEW YORK, NY

## WHAT WE'VE LEARNED BEST PRACTICES





**RECENT WORK** 

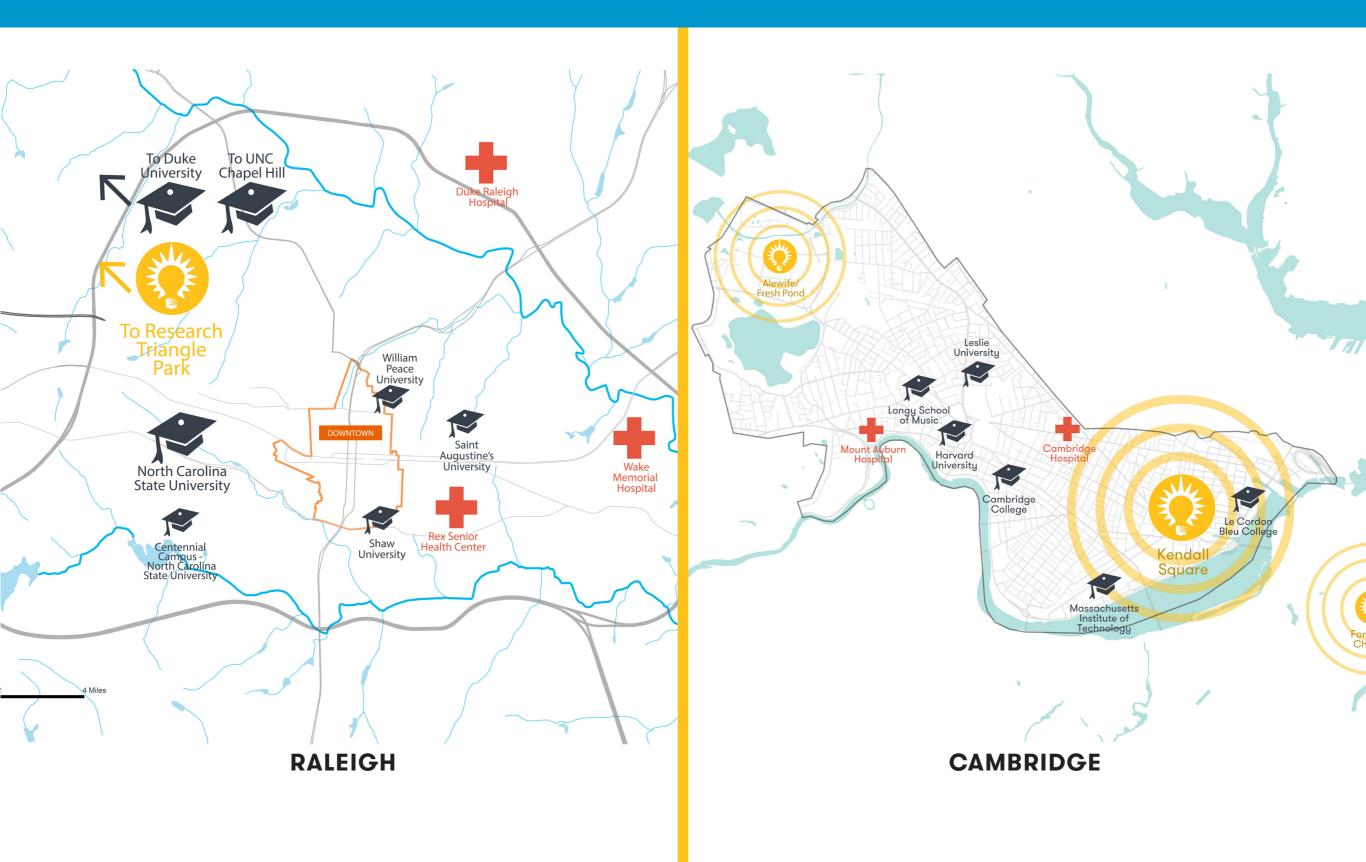


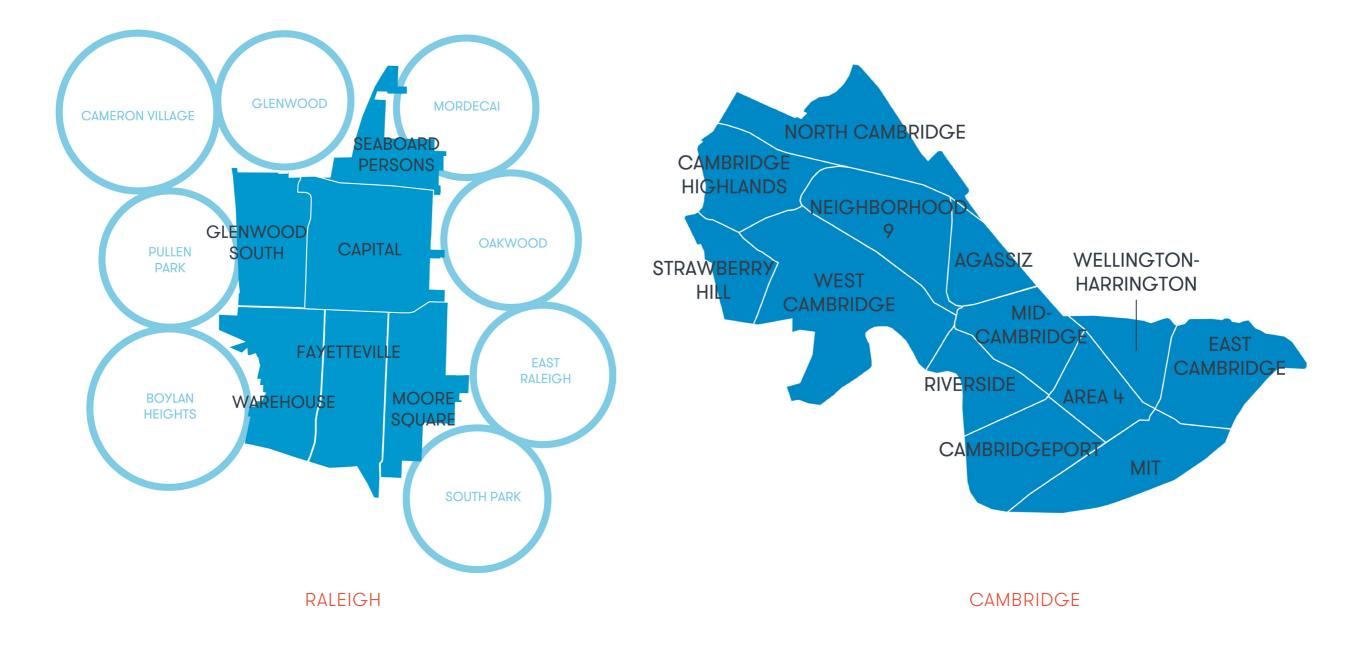
### **NATIONAL TRENDS**



### RALEIGH, NC DOWNTOWN EXPERIENCE PLAN

### **INNOVATION ECOSYSTEMS**



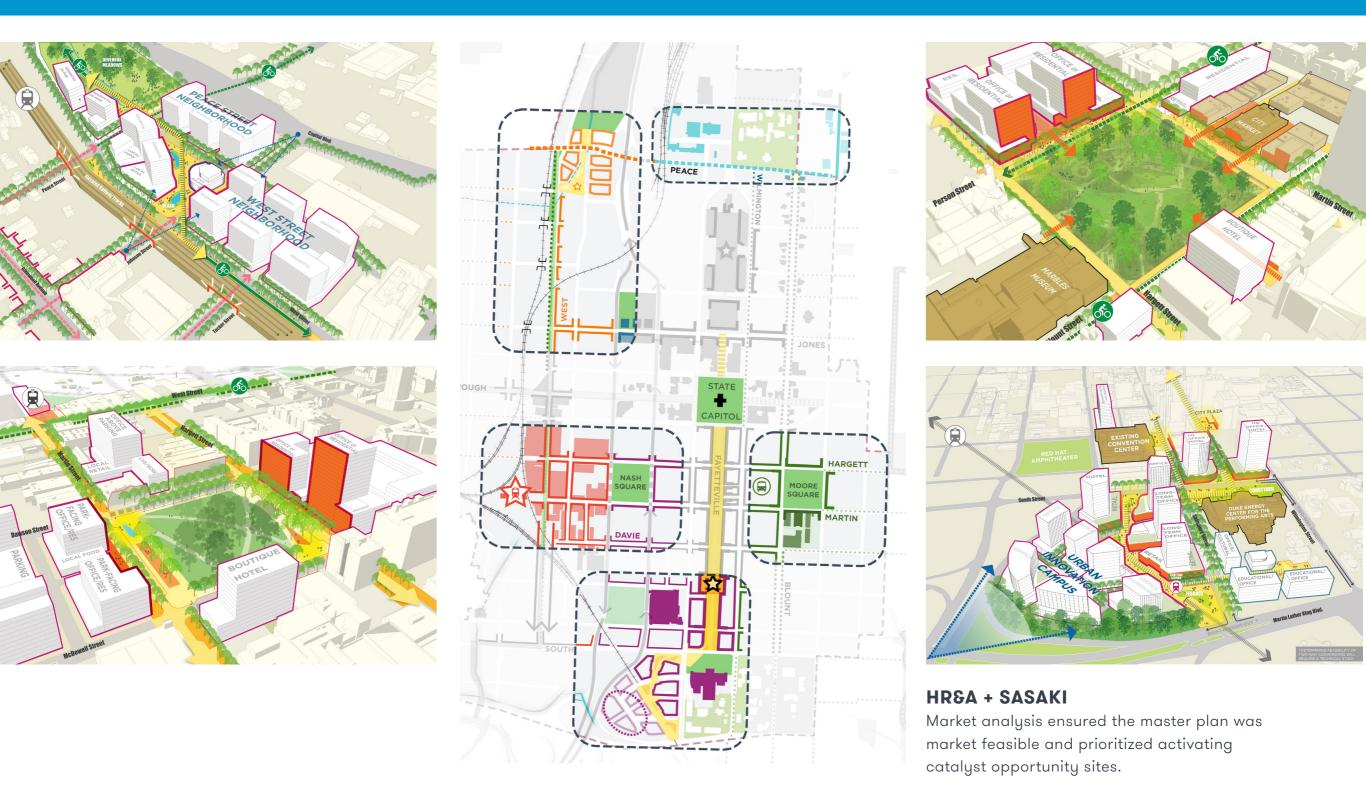


### **CITIES OF NEIGHBORHOODS** DISTINCT IDENTITIES AND CHARACTERS

### A CITY-WIDE VISION600 PEOPLE6 NEIGHBORHOOD VISIONS325 PEOPLE



### **DISTINCT NEIGHBORHOOD PROJECTS**



### CITIES OF PUBLIC SQUARES STRONG HISTORY AND SENSE OF PLACE



MOORE SQUARE RALEIGH, NC HARVARD SQUARE CAMBRIDGE, MA

X250' LOW POINT

### **HISTORIC FRAMEWORK**

X250' LOW POINT

	North Street.							
	940 340 4	le sta	260	162	0/2 340	896 10	1	
912 392 492		92 092	696 1	8:5	612 \$12	1	650 7.52	T
1.52 642 Hoz	- 9	12 \$46	fra	240	842 041	P	150 136 152 dec	1
PIS 812 762	\$15 052 bi	re the .	623	922	922 PEZ	Est Ba		1
8+3 6+3 dra	9/3 \$12 0	12 102	8/2	- 14	bre dag			0
305 46 012	642 865 40	1 gds	đ	8	Eby 84	161 061	601 dx1	
921 321 111	12/ 2.91 [10	· w		X	350		2	1
04 401 291	las 991 Ja	1 101 5			HG	+ PO	NT 41	
1 2.3/ ESPIESH 1		+ H-		-11-	71 091	631 271 Ety 2.11	431 931	
1816 Jul 951		241 1			3	247 67	14/ 00/	L
2 21 131 421	2	941 31		-11-	11 344	2	-561 461	-
9 41 3 81 401 5	01 201 [101	7			4 96		64 201	
06 61 18 1	8 98 38	15 51	tet	-11-	+ +	36 36 64 8/	16 26	
42 56 24 1	1 0/ 69	89 4	9					1
23 Las 23 5		45 1.5				59 29 14 94	19 09	
27 15 14 6	11 14	26 39					59 04	6
96 56 96 50	66 12	01 61	-		+ ++	16 08	51 82	200
0	6 8		7	TI	7			-

reite Kinde

X250' LOW POINT

X250' LOW POINT

### EXISTING OPEN SPACE

÷

### FUTURE OPEN SPACE FRAMEWORK

**DIX DEVEREAUX** 

GREENWAY


CHAVIS-OAKWOOD GREENWAY

UNIVERSITY

UNIVERSITY

÷

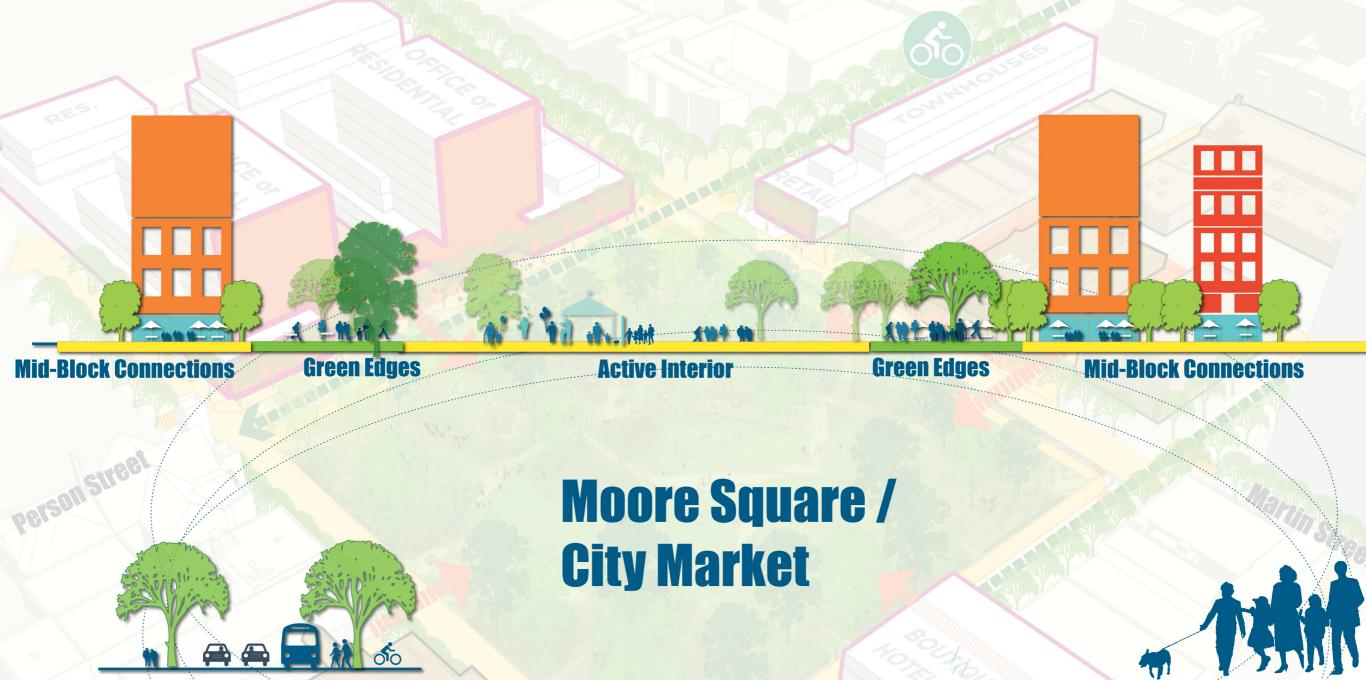
### **CHANGING DEMOGRAPHICS**



IN EACH CITY, 40% OF THE POPULATION IS AGE 25-34. THE NATIONAL AVERAGE: 23.2%

### MOORE SQUARE DISTRICT CATALYST



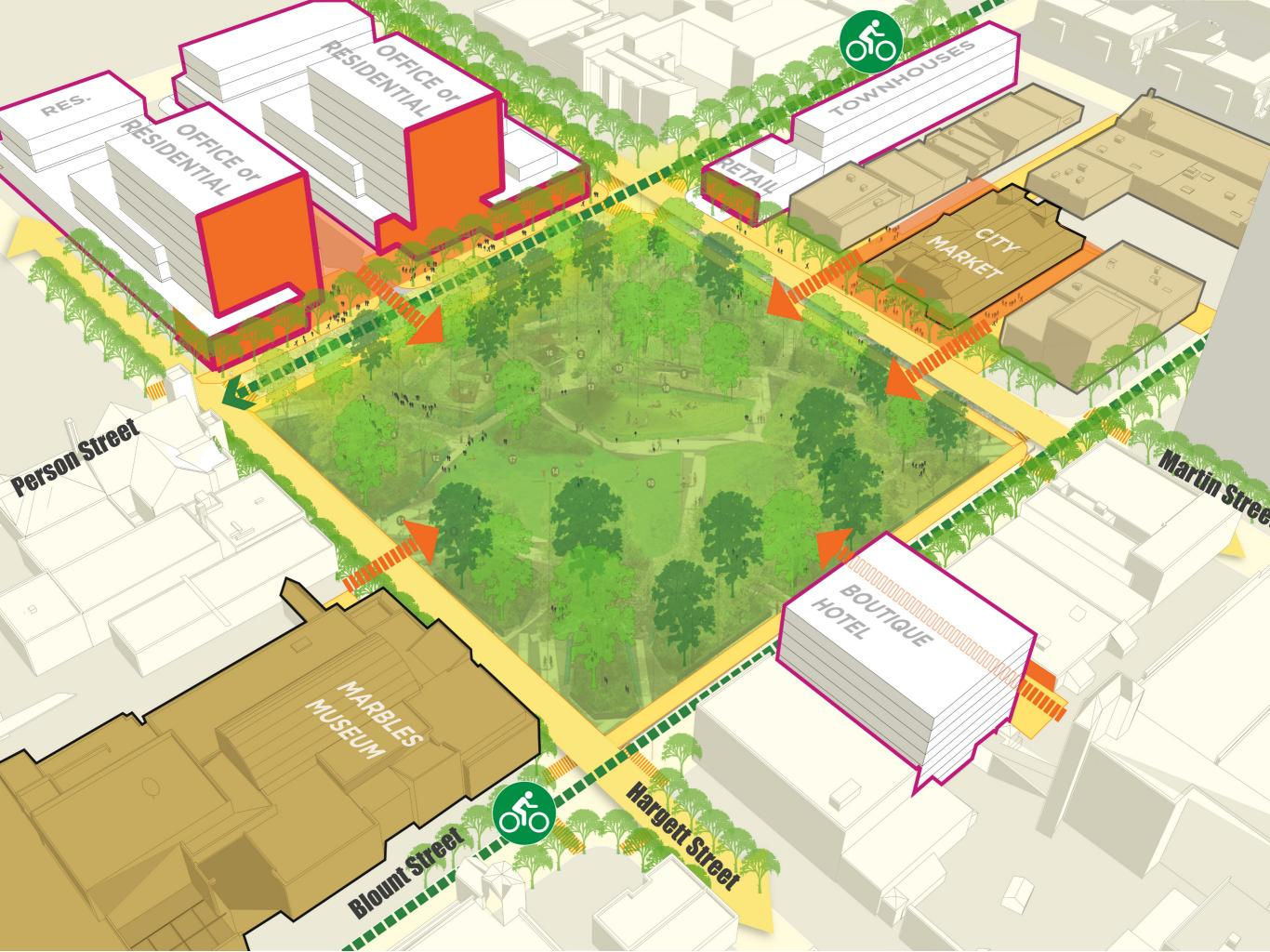


**Connective Streetscape** 



**Family Friendly** 

**Art and Food** 



### IMPLEMENTATION DESIGN AND POLICIES

CLARIFIED GOALS

for city-owned land

#### DISPOSITION FRAMEWORK

ay Plazas

for city land in order to meet community goals

#### **RENEWED FOCUS**

on creating affordable housing in Downtown

### WHAT IF?



## A MORE EQUITABLE CITY?



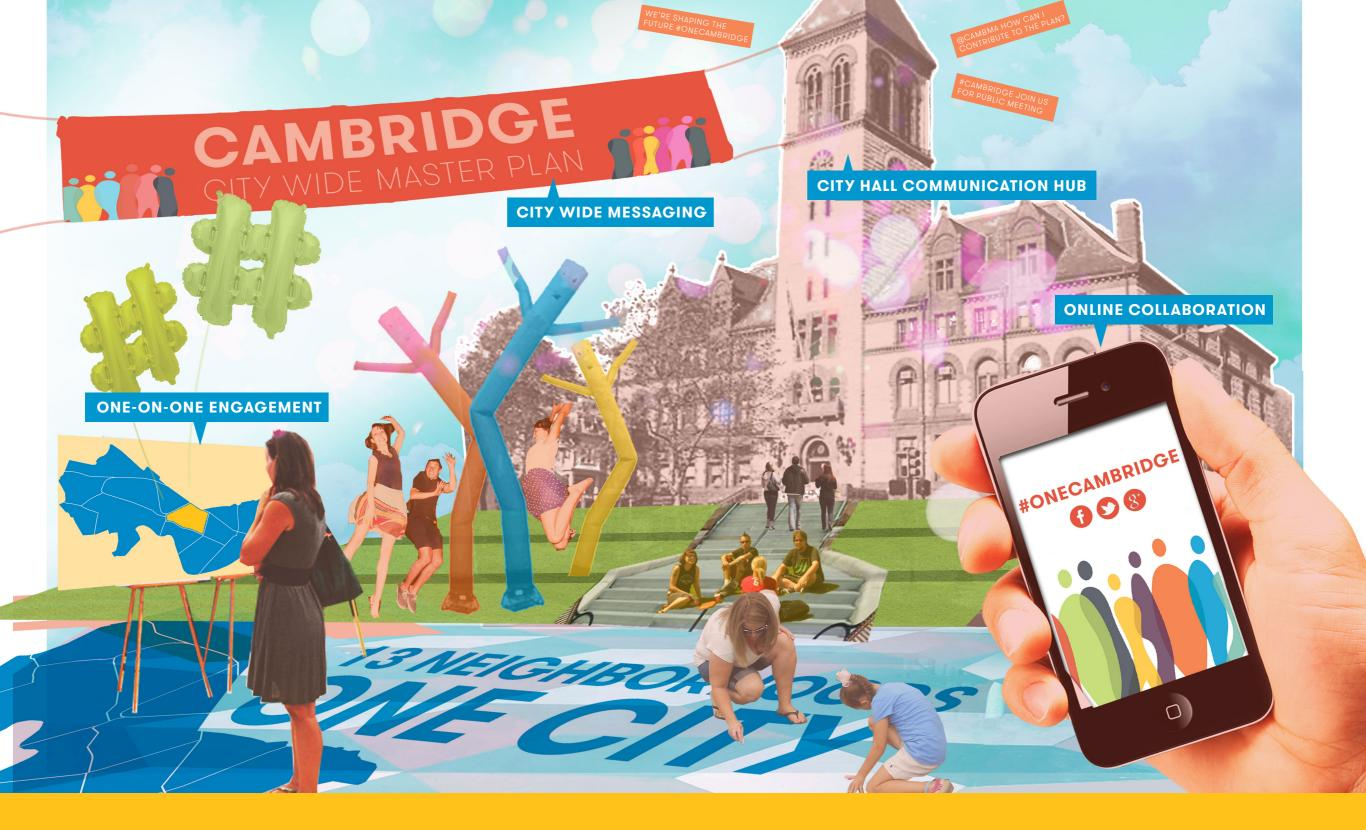
AND AND AND



# WHAT IF CAMBRIDGE WAS THE MOST SUSTAINABLE & RESILIENT CITY?



### WHAT IF CAMBRIDGE WAS EVEN MORE HEALTHY AND LIVABLE?



### WHAT IF THIS WAS A FUN AND TRANSFORMATIVE PROCESS?

### THANK YOUS QUESTIONS?



#### WHAT IF CAMBRIDGE WAS A MORE EQUITABLE CITY?


### WHAT IF CAMBRIDGE WAS THE MOST SUSTAINABLE & RESILIENT CITY?

### WHAT IF CAMBRIDGE WAS EVEN MORE HEALTHY AND LIVABLE?

### WHAT IF THIS WAS A FUN AND TRANSFORMATIVE PROCESS?







### 13 NEIGHBORHOODS ONE CITY



Brie Hensold PRINCIPAL-IN-CHARGE URBAN PLANNER



**Gina Ford, ASLA** DESIGN PRINCIPAL LANDSCAPE ARCHITECT



Caitlyn Clauson PROJECT MANAGER URBAN PLANNER



Romil Sheth URBAN DESIGNER



Nina Chase LANDSCAPE ARCHITECT



Allen Penniman PLANNER / MGMT SUPPORT



Nick Jackson COMPLETE STREETS TOOLE DESIGN



Eleanor Pries Grace Wu URBAN PROTOTYPES SITELAB



Christi Apicella Gary McNaughton TRANSIT/CARS MCMAHON





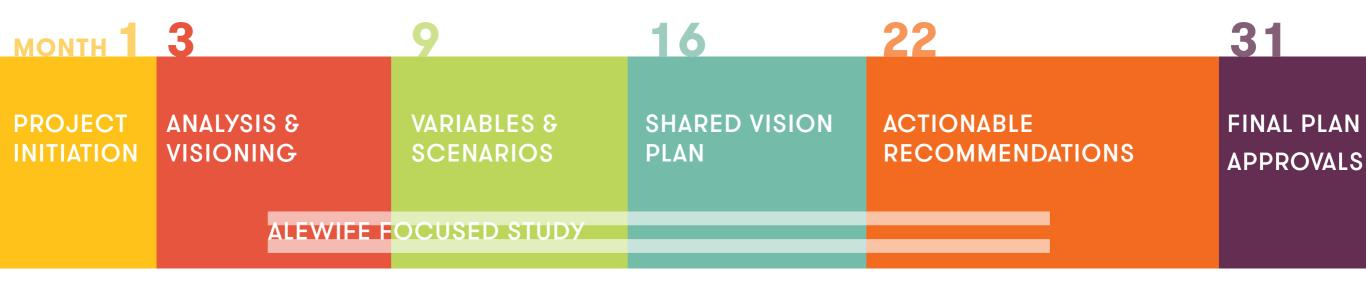
Byron Stigge, P.E. INFRASTRUCTURE + ENERGY LEVEL



Julia Africa PUBLIC HEALTH HARVARD CENTER FOR HEALTH AND THE GLOBAL ENVIRONMENT

### COLLABORATIVE RESPONSIVE TEAM

### **NEXT STEPS**



### **MULTIPLE ENGAGEMENT OPPORTUNITIES**







# CITY WIDE MASTER PLAN